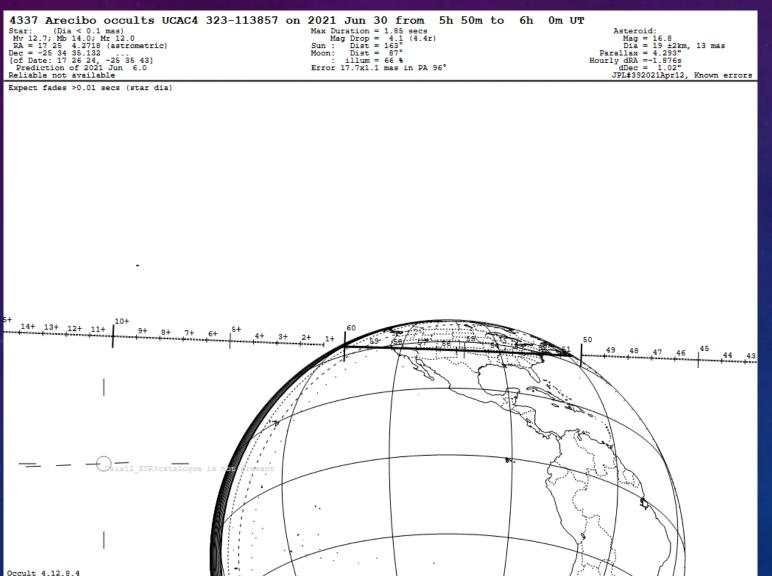


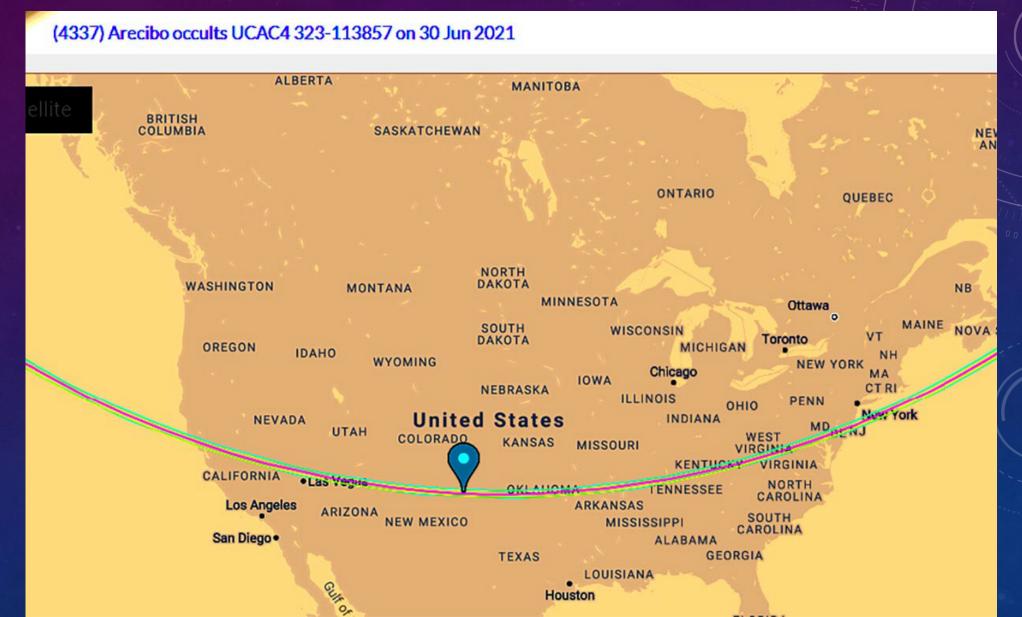
RICHARD NOLTHENIUS, PHD
CHAIR, DEPT OF ASTRONOMY
CABRILLO COLLEGE, SANTA CRUZ, CA

THE PERFECT PATH? CROSSING THE U.S. COAST TO COAST, PROMISING A LARGE TURNOUT OF OBSERVERS. 12.7 MAGNITUDE STAR 25 DEGREES UP IN THE SOUTHERN MILKY

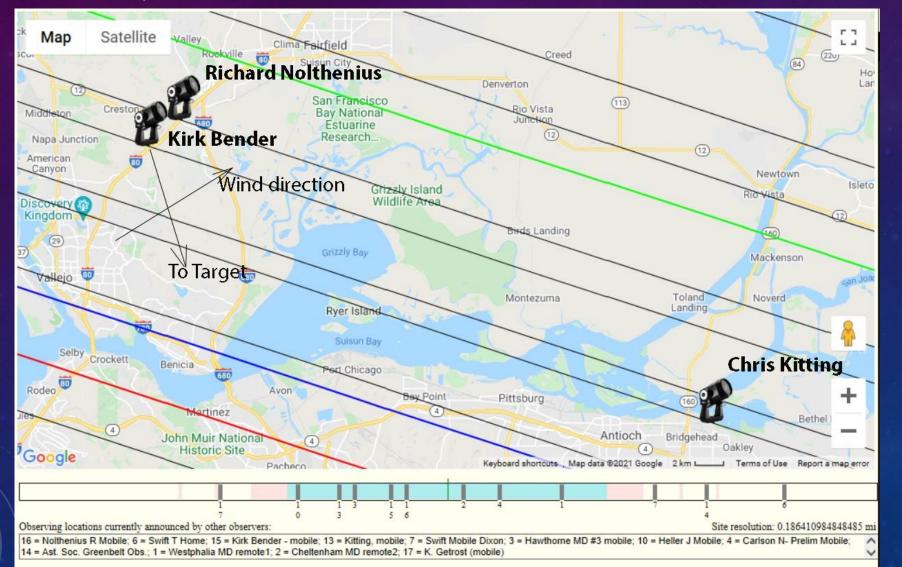
WAY



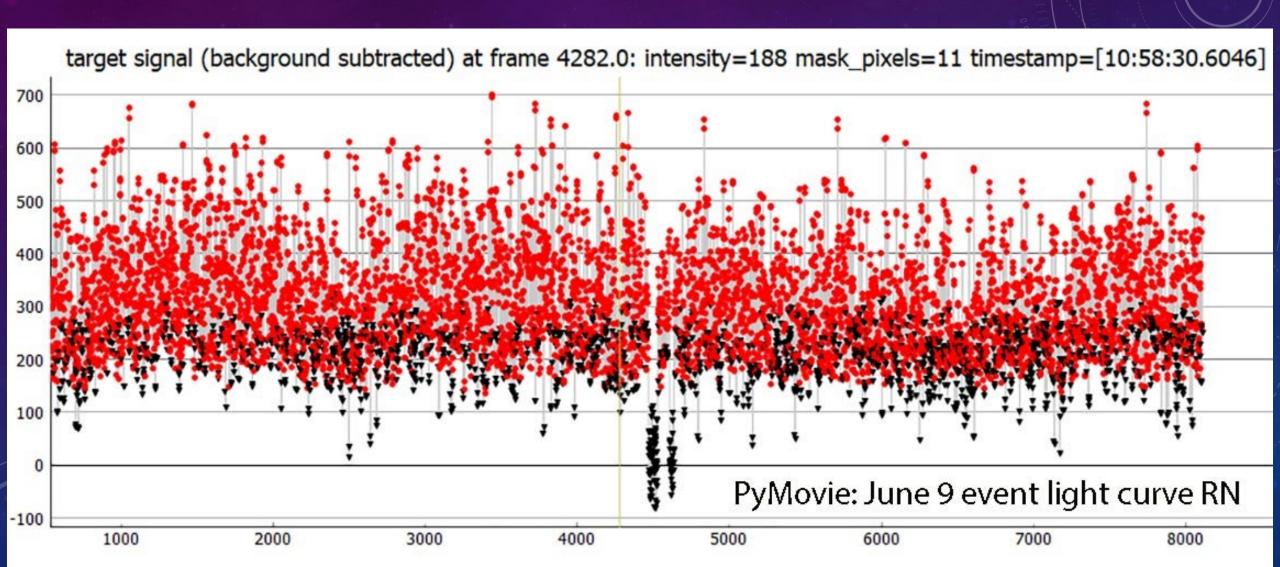
CROSSING THE BAY AREA, ARIZONA, OK, AND MARYLAND — ALL HOT BEDS OF ASTEROID OCCULTATION ENTHUSIASM!



MY 3-MAN TEAM WAS ALL SOUTH OF THE CENTERLINE. THE WIND DIRECTION WAS ~PERPENDICULAR TO THE EVENT AZIMUTH, ALLOWING THE POSSIBILITY OF WIND PROTECTION



JUNE 9 EVENT: GOOD SEEING, 2X BRIGHTER STAR (V=12.0), NO WIND, ALLOWED GOOD S/N. BELOW IS THE PYMOVIE LIGHT CURVE FOR NOLTHENIUS. CONTRAST THIS WITH THE TOUGHER JUNE 29 EVENT...

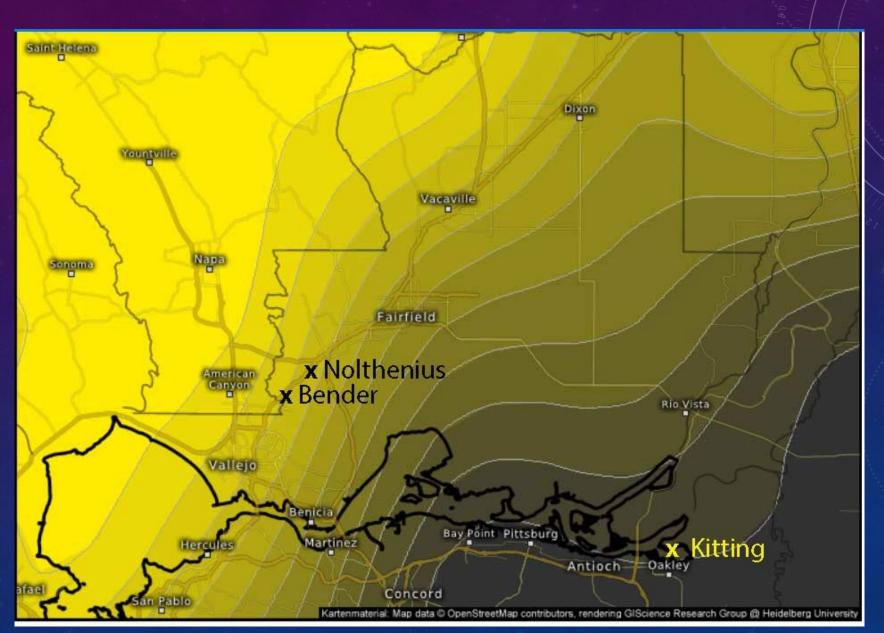


35 KNOT WINDS, POOR SEEING, BRIGHTER SKIES, 25 DEGREES ALTITUDE, AND A STAR AT ½ THE BRIGHTNESS OF THE JUNE 9 EVENT. SO, IT WAS A CHALLENGE....



WE ALSO HAD TO WORRY ABOUT POSITIONING TO AVOID CLOUDS... WHICH ACTUALLY NEVER SHOWED UP. CLEAN SKIES

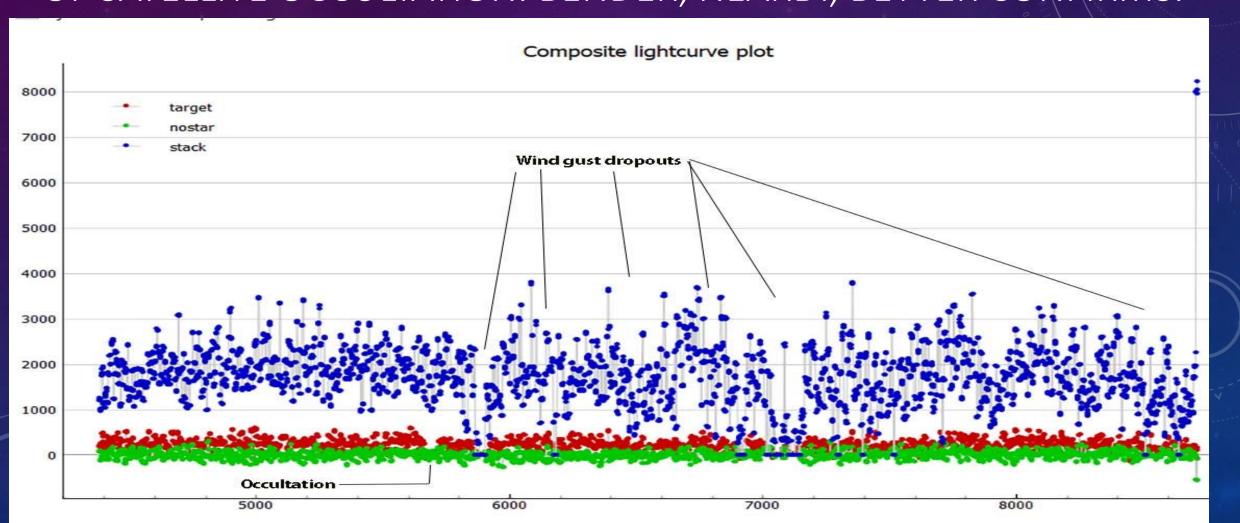
FOR ALL.



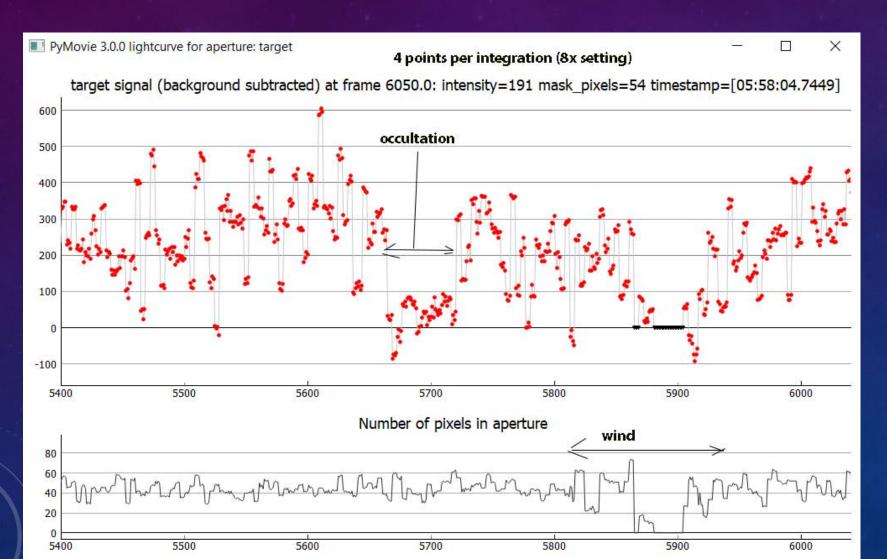
WIND WORSENED. I MOUNTED A TABLE ON CAR ROOF, LASHED LEGS TO BIKE CARRIER. THAT HELD THROUGH THE EVENT, BUT SHORTLY AFTER, IT WORKED LOOSE AND FLEW OVER THE TELESCOPE, KNOCKING ME OVER AS I STOOD ON THE NEAR SIDE OF THIS PICTURE AT THAT TIME. RISKING LIFE/LIMB FOR SCIENCE!



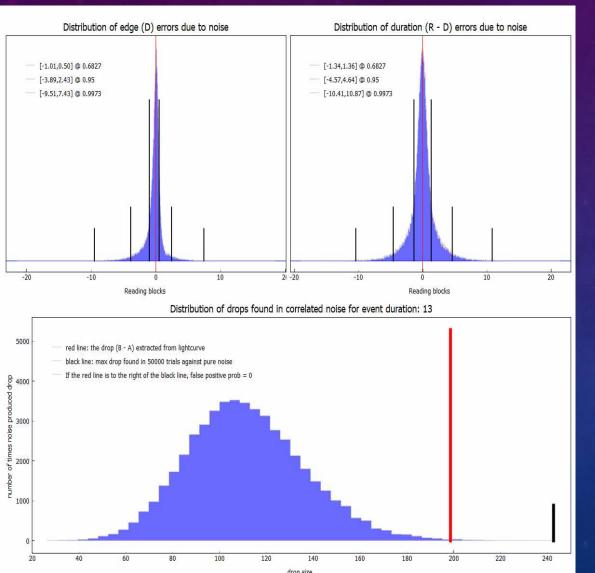
NOLTHENIUS DATA: TARGET STAR IN RED. WORST WIND GUSTS
STARTED JUST ~5 SEC AFTER THE EVENT. PYMOVIE LOST ACQUISITION
OF EVEN THE BRIGHT TRACKING STAR AT THESE TIMES. NO EVIDENCE
OF SATELLITE OCCULTATION. BENDER, NEARBY, BETTER CONFIRMS.



ZOOMED IN ON OCCULTATION MOMENT. 8X INTEGRATION ON WATEC 910HX, 8" CELESTRON 8SE WITH F/3.3 REDUCER. NOLTHENIUS RAW LIGHT CURVE FROM PYMOVIE



FORMAL FALSE-POSITIVE ERROR HISTOGRAM FROM PYOTE ON NOLTHENIUS DATA. FALSE POSITIVE PROBABILITY TINY, BUT NON-ZERO

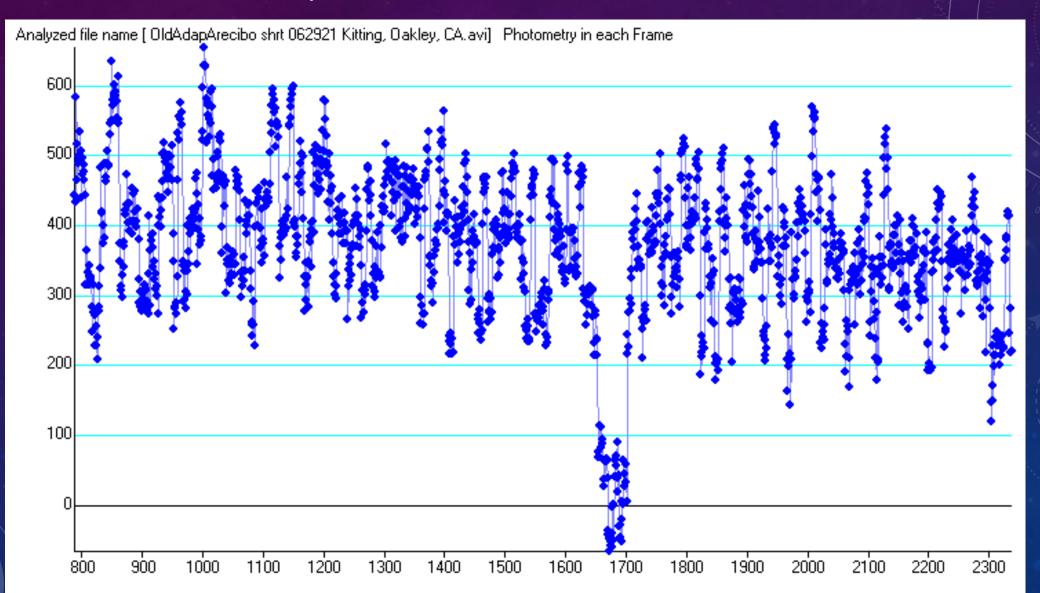


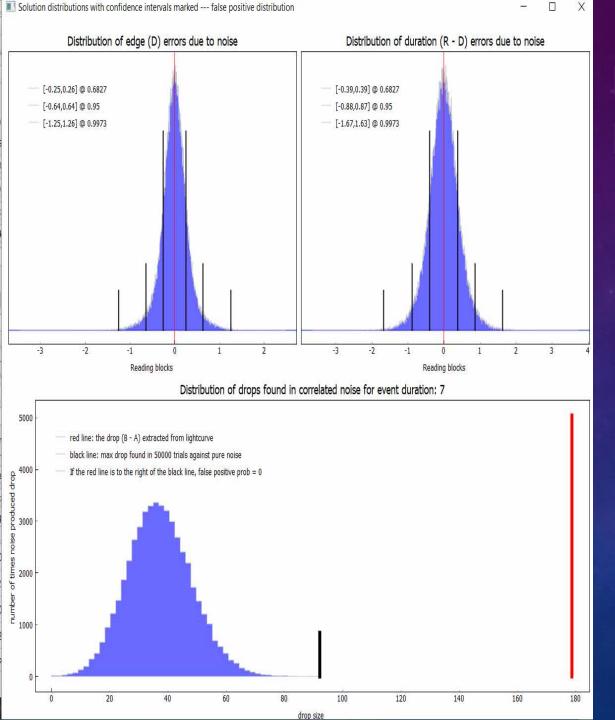
- Wind shake events left in the .csv data analyzed by PyOTE
- These are clearly wind-shake: <u>All</u> stars shook and lost acquisition!
- Current coding does not permit using the calm periods data if it is not contiguous with the event,
- This pushes the PyOTE decided false-positive probability higher than necessary (99.995% certain of a positive, is this the criterion??)

IN ADDITION TO KIRK BENDER, WE ADDITIONALLY HAD DR. CHRIS KITTING...

- Chris is a professor of marine biology at CSU East Bay, and was going to be inside the occultation path doing marine research in the Delta region he set up at, near Oakley, and brought his astro equipment along, and took time out to get the occultation.
- He's occasionally done other high-value occultation attempts in the past, and his 10"
 Newtonian had good light gathering for this difficult event.
- Getting the data from his Sony DV camcorder to his Mac computer and then analyzed into a CSV file was a challenge, due to driver errors and the general trouble we've had in transfers into computers... but ultimately successful.
- He spent much time away from his research to contribute to this campaign and deserves our thanks.

KITTING'S LIGHT CURVE, ZOOMED IN ON EVENT (OTHER DATA IN WINGS NOT SHOWN). NO EVIDENCE OF THE SATELLITE.

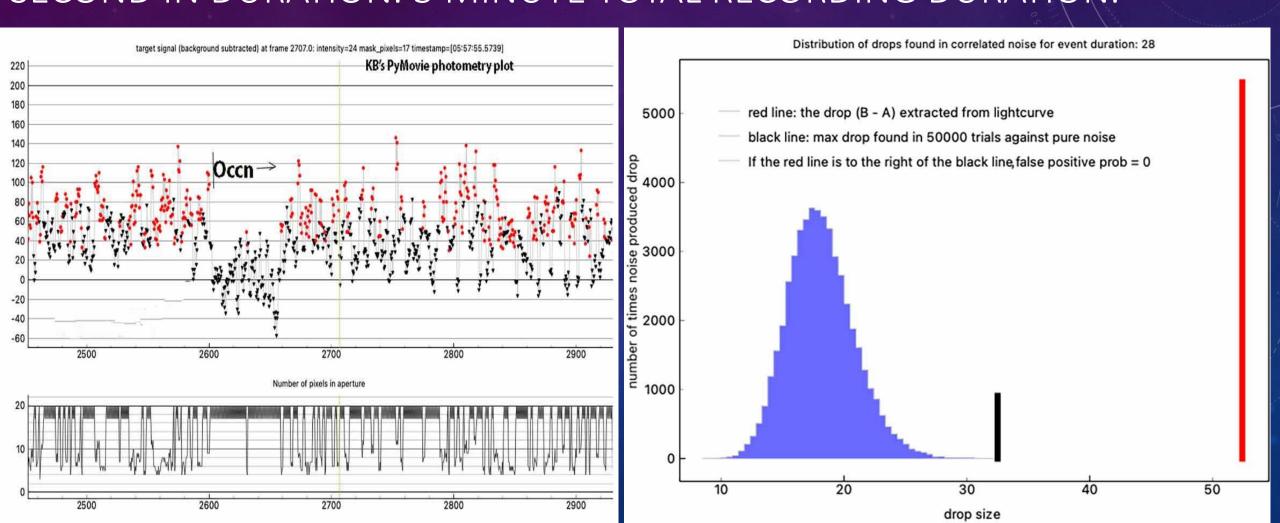




KITTING'S FALSE-POSITIVE HISTOGRAM. SOLID!

- 10" f/4.5 Newtonian, Watec 910hx with IOTA VTI. Sony video-cam for recording MiniDV.
- Clear, slight breeze but did not interfere with stability.
- Left on 16x in the rush; could have done 8x or even 4x.

KIRK BENDER'S PYMOVIE LIGHT CURVE. MUCH LESS WIND TROUBLE. 4X SETTING, IDENTICAL EQUIPMENT AS NOLTHENIUS. ANY SATELLITE EVENT WOULD HAVE TO HAVE BEEN ONLY A SMALL FRACTION OF A SECOND IN DURATION. 3 MINUTE TOTAL RECORDING DURATION.




I'M EXTREMELY IMPRESSED WITH PYMOVIE'S ABILITY TO GET SIGNIFICANTLY HIGHER SIGNAL OUT OF ATMOSPHERICALLY CHALLENGED DATA, VS. LIMOVIE.

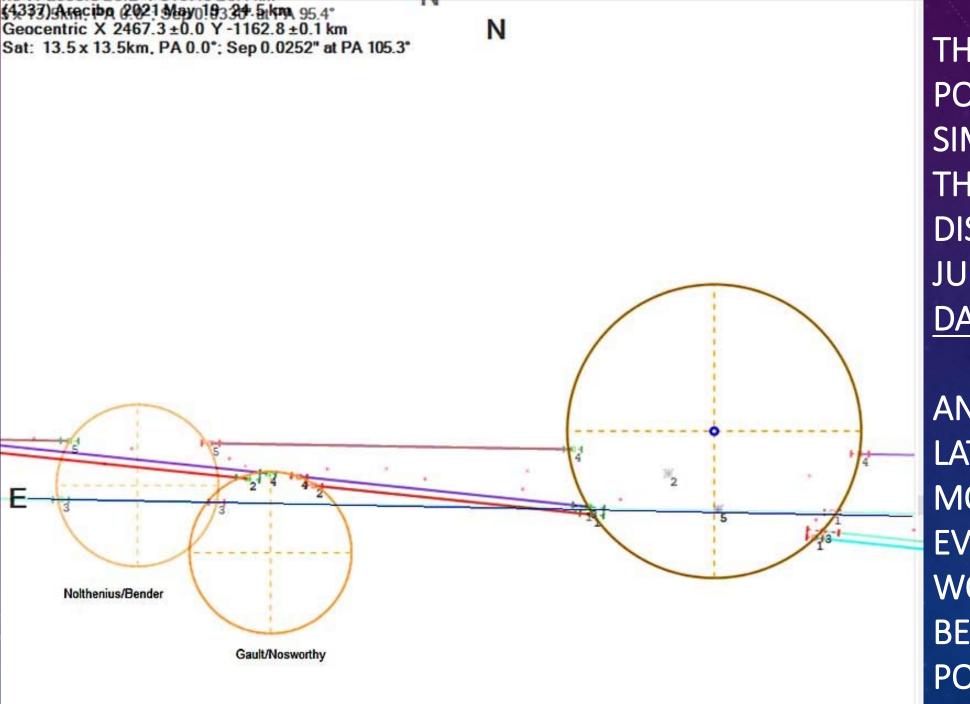
 I was skeptical at first, but have become a convert of its remarkable adaptive skills in allowing maximum extraction of data from our recordings. Occultationists should be using PyMovie

But I do have suggestions for PyMovie, PyOTE...

- 1. Allow observer to surgically delete brief periods of wind shake (or tripod-tripping, etc.) out of CSV record. Modify "trim" feature in PyMovie to allow this
- 2. When selecting the D and R regions for PyOTE to search, allow the bottom of the occultation to be used for both the D region and the R region. Currently, it forbids this. A good sampling of occulted vs unocculted can only help better determine the D and R moments.
- 3. In PyOTE, allow the observer to select an arbitrary smoothing length for using the comparison star in the light curve of the target. Why? Because long integration times and fast moving clouds can require the smoothing time to be much less than 30 data points, which is the current lower limit.

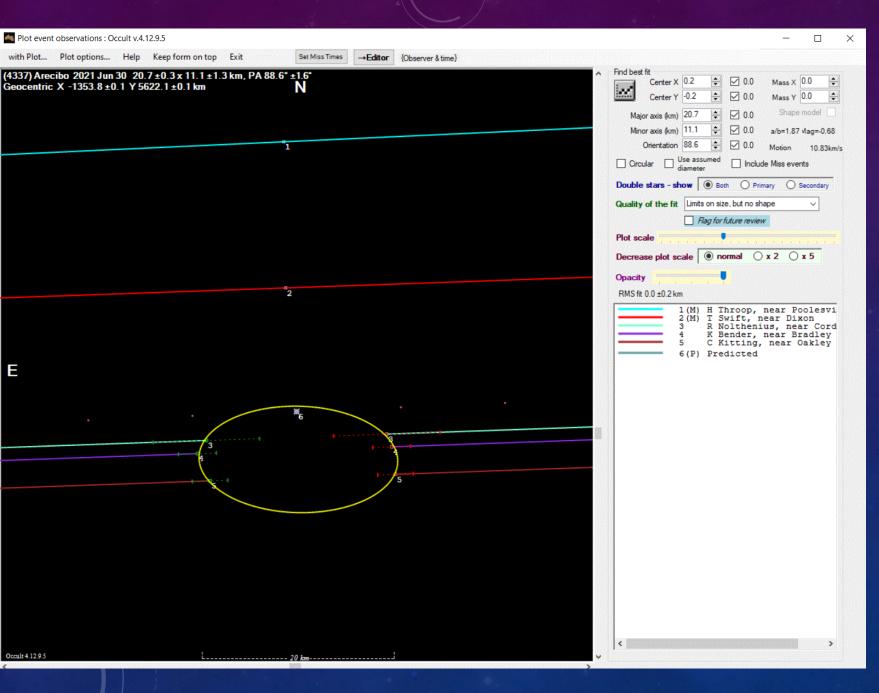


USING THE SKY SAFARI APP ON KIRK'S IPHONE - SHOWS THE **ASTEROID AND** HORIZON AT USER-SPECIFIED TIME, **ALLOWING** CONFIDENCE OF A **CLEAR HORIZON VIEW** AT EVENT TIME



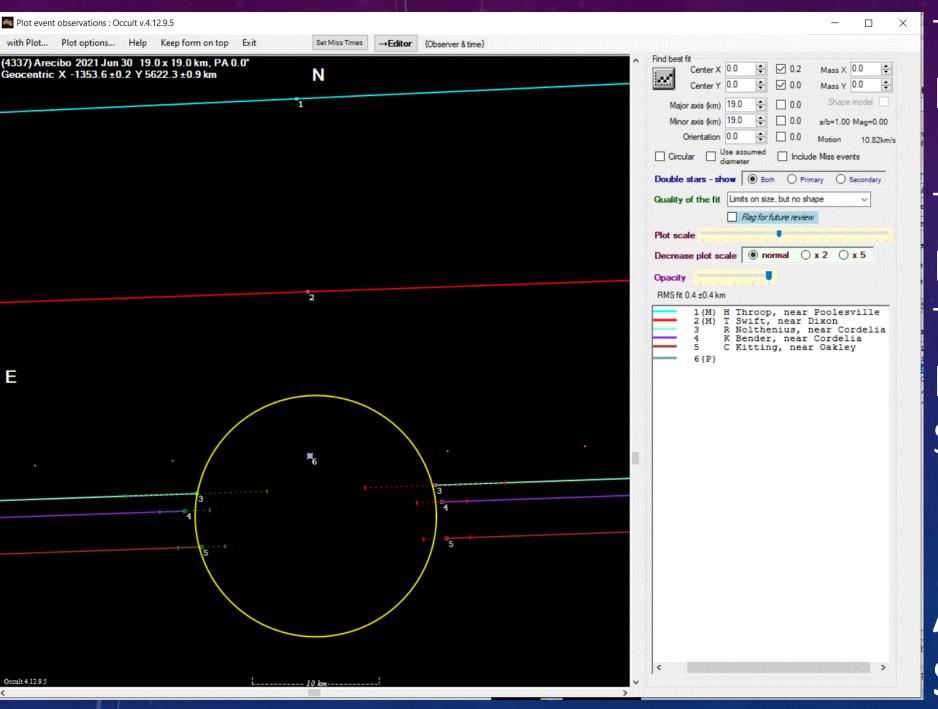
THE SATELLITE
POSITION WAS
SIMILAR FOR BOTH
THE MAY 19/20
DISCOVERY AND THE
JUNE 9 EVENT 20.708
DAYS LATER.

ANOTHER 20.788 DAYS
LATER, WE HAVE THE
MOMENT OF OUR 3RD
EVENT: JUNE 29.
WOULD THE SATELLITE
BE IN A SIMILAR
POSITION AGAIN?



TAKING OUR FORMAL JUNE 29/30 EVENT TIMINGS GIVES A PRETTY **ELONGATED MAIN** BODY... BUT THE TIMING **ACCURACIES ON THIS** BRIEF 1.9 SEC DIFFICULT **EVENT EASILY ALLOW A** MORE LIKELY FIT:

A CIRCLE WORKS
FINE... (NEXT SLIDE)



THE SKY PLANE PLOTTED RESULT:

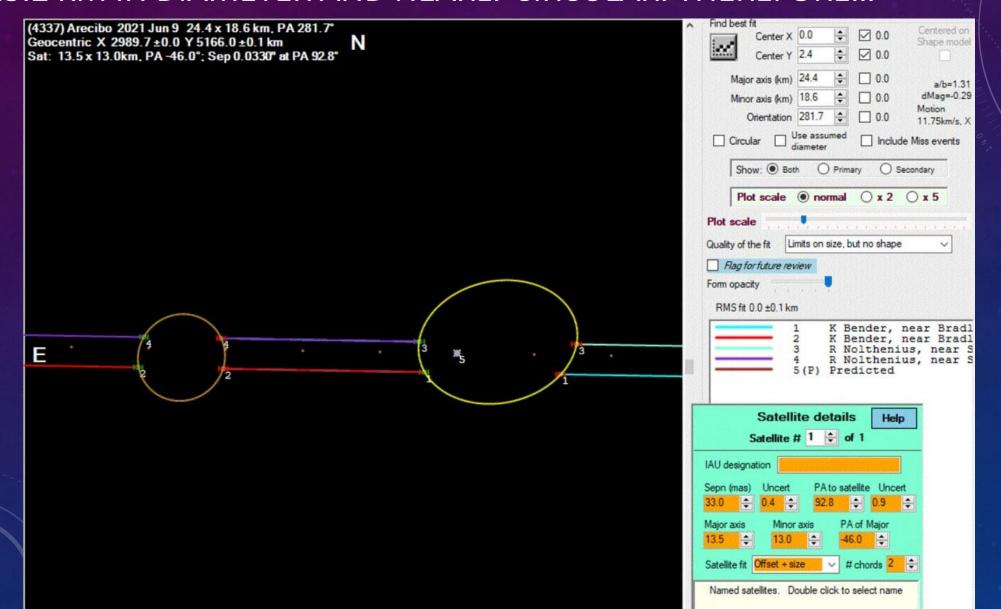
TED SWIFT NEAR DIXON, AND H.
THROOP
FARTHER EAST,
SAW MISSES.

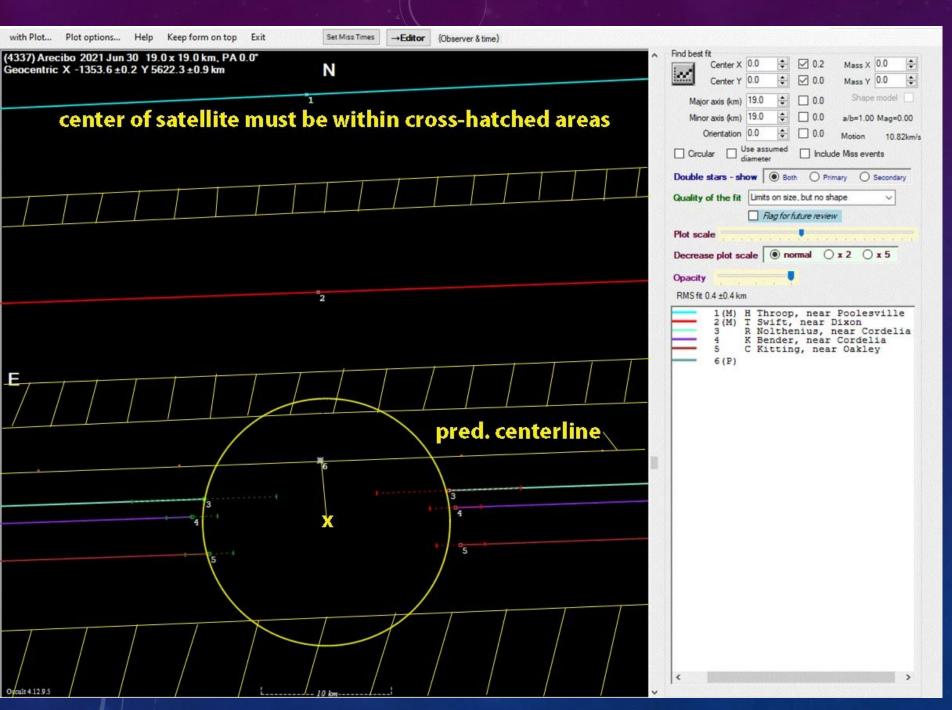
ALAS, NO SATELLITE HIT

OUR D, R TIMES NOT ACCURATE ENOUGH TO SAY MUCH ABOUT THE POSSIBILITY WE SAW A BLENDED IMAGE OF ARECIBO + MOON.

- However, if not a blended image, then the small formal errors on the Arecibo main body path suggest...
- ... the moon would likely be <u>north</u> of the main body, since our best fit shows the main body centered significantly <u>south</u> of the centerline, unlike at the prior two events where main body was significantly closer to the centerline
- But if the satellite were as close in the north/south direction as for the May 19 Gault/Nosworthy discovery and the June 9 Nolthenius/Bender confirmation, then there's precious little space for that satellite to have escaped our June 29/30 net...

THE WELL MEASURED DIAMETER AT THE JUNE 9 EVENT SAYS THE SATELLITE WAS 13.2 KM IN DIAMETER AND NEARLY CIRCULAR. THEREFORE...






THIS REQUIRES THE CENTER OF THE SATELLITE TO BE WITHIN THE CROSS-HATCHED AREAS ON JUNE 29/30 EVENT... NOT IMPOSSIBLE, **BUT UNLUCKY FOR** SURE.

BUT HOW SMALL
MUST THE SATELLITE
SEMI-MAJOR AXIS
BE?

THE NOLTHENIUS/BENDER JUNE 9 TRACKS WERE <u>SELECTED</u> TO GET THE MAIN BODY. THE GALT/NOSWORTHY MAY 19 (FIXED SITES) ENDED UP MIMICING THIS TOO, SO THE FACT THE SATELLITE WAS CLOSE TO THE MAIN BODY FOR BOTH OF THESE EVENTS DOESN'T NECESSARILY IMPLY THE SATELLITE IS IN A CLOSE ORBIT... THEY'RE NOT RANDOM


TRACKS



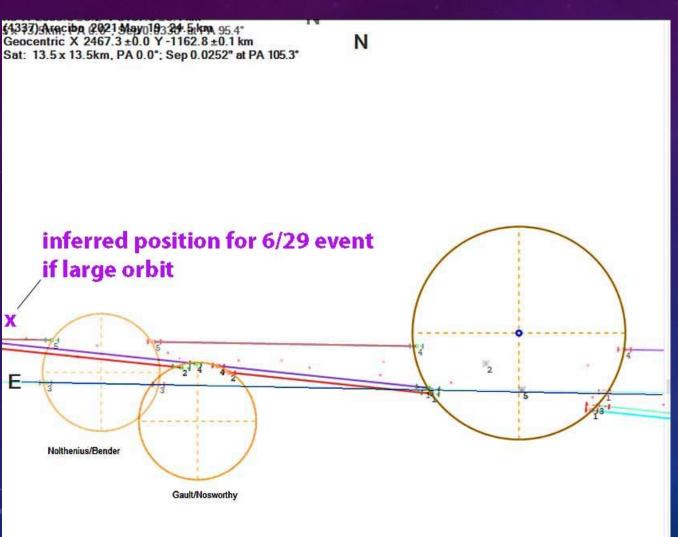
SO, HOW FAR AWAY COULD THAT MOON BE?

- The absolute limit is the Hill Radius; gotten by matching the centrifugal force in the asteroid orbit to the gravity from the attractor (the sun). Arecibo's orbit around the sun is nearly circular (e=.09).
- The speed of the shadow translates to 10.2 km/sec.
- Assuming an outer belt representative density of ~1.9 g/cm³, then the Hill radius of 8700 km corresponds to 850 sec or 14 minutes! Beyond our +- 1.5 minute recording period.
- However, the large majority of asteroid satellites orbit within the ~47 main body diameters (of 24 km) we recorded.
- If the satellite orbit is elliptical, then the limit could be smaller, since it's the farthest point that controls here, not a itself.

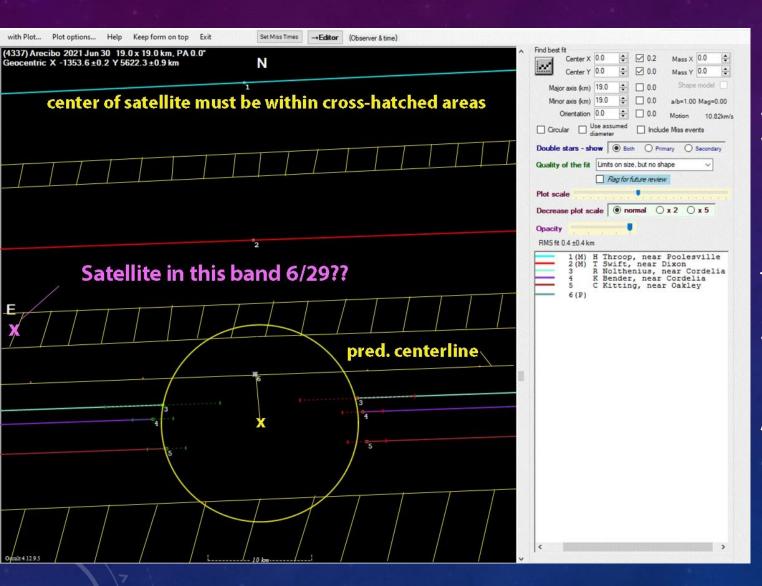
ARECIBO IN ITS ORBIT AT EVENT TIME



ORBITAL PERIOD:



IF THE ORBIT IS REASONABLY LARGER THAN THE SEPARATIONS HERE, THEN THE VERY CLOSE MATCH IN TIME INTERVALS FROM THE MAY 19->JUNE 9 -> JUNE 29 EVENTS (20.708 DAYS VS. 20.788 DAYS) SUGGESTS A SIMPLE EXTRAPOLATION PUTS THE SATELLITE AT THE PURPLE POSITION FOR OUR JUNE 29 EVENT.



FOR A DIAMETER OF 13 KM, THE SATELLITE CENTEROID MUST BE WITHIN THE BANDS OF CROSS-HATCH IN ORDER TO NOT HAVE PRODUCED AN OCCULTATION AT THE SUCCESSFULLY RECORDED SITES. IT'S TEMPTING TO INFER P~20.0 DAYS, BUT IT COULD BE AN INTEGER FRACTION OF THAT, OR EVEN PERHAPS 2 OR 3 TIMES HIGHER.

ASSUMING A TYPICAL DENSITY OF 1.9 G/CM³, GIVES MASS OF SYSTEM = 11.9 X 10¹⁸ g

- Then let's assume an orbital semi-major axis of a=100 km =~2x the Gault/Nosworthy position, projected onto sky.
- Then Kepler's 3rd Law gives...
- orbital period of only \sim 2.58 days (P proportional to $a^{1.5}$
- But poorly constrained by our sparse data...

THERE'S A 50% CHANCE THE SATELLITE WAS ON THE SAME SIDE OF THE SKY PLANE AT BOTH THE MAY 19 AND JUNE 9 EVENTS (AND A 50% CHANCE IT WASN'T).

- If on the <u>same</u> side, then it argues the orbital period is an integer fraction of ~20 days
- So; 10, 6.667, 5, 4, 3.333, 2.857, 2.5, 2.222 days are possible.
- Unlikely less than that as it strains the position at the June 9 event.
- If the satellite was on opposite sides of the sky plane at the May
 19 and June 9 event, It could also be 40 days, or even 60 days.

THE BEST WAY?... FIND THE PHOTOMETRIC PERIOD OF (4337) ARECIBO.

- Tidal locking is likely, so that any ellipticity or varying albedo should produce a photometric period = orbital period of satellite.
- The <u>Johnston data base</u> gives the most up to date information I can find on (4337) Arecibo.
- No photometric period is given.
- But the PANSTARRs database should have many observations of this asteroid, if deep enough (Arecibo rarely exceeds 17th magnitude).
- And the <u>SuperWASP database</u> was used to help classify variable stars from their periodograms, and may also have solar system objects (with their varying positions) also available. Not all data is publicly available. A quick look did not show me how to get asteroid photometry data.

2ND BEST WAY – GET ONE MORE OCCULTATION

- While it's true the mass of the objects is not a given and therefore we really need 4 observations to fix an orbit, still it's reasonable to guess a typical density, hence mass, and then have a good set of guesses for the position at future occultations, for placing observers.
- The period P only varies with the square root of the system mass M, and so is not very sensitive to the assumed density – this is good.
- But it also means for the interesting science, we need a very well-determined orbit. But, for the near term, our goal is to optimally guess how to place observers at future events.


IT'S POSSIBLE THE PAIR PRODUCE MUTUAL ECLIPSES, SUGGESTIVE FROM THE SKY PLANE PLOT

- Eclipses have a distinctive light curve and so good enough photometric data could distinguish that from, say, an albedo variation or shape variation.
- If a good case of multiple eclipses were seen, it would provide the period unambiguously

ANOTHER WAY: GET THE VELOCITY OF THE SATELLITE WITH JUST ONE MORE OCCULTATION

- For a Period of 2.5 days, the satellite moves its own 13km diameter every ~48 minutes
- With another cross country or intercontinental path, we could, with good timings, get a handle on the velocity of the satellite. This could rule out many of the possible periods.
- For this, I suggest a good strategy would be for at <u>least two of the widely</u> spaced observers to be on the same track, to minimize topographic variation-caused time differences, and isolate the velocity.

(4337) ARECIBO WILL REMAIN IN THE MILKY WAY FOR SEVERAL MORE MONTHS – HRISTO'S NEW OCCULT-WATCHER CLOUD SITE HAS MANY MORE PREDICTIONS. NOTE: CABRILLO COLLEGE OBSERVATORY HAS A 12.5" SCT (FIXED, ALAS) WITH WATEC 910HX CAPABILITY.



LAST SLIDE: SCIENTIFIC VALUE

- There are currently only 201 main belt asteroids with known satellites.
- With firm periods and orbital sizes, you can calculate the mass of the objects.
- Mass and size give density, and thus a giant step towards likely composition
- Multi-\$Million pick-up-surface-and-bring-home missions, like Hayabusa, only get what's on the surface, which could be detritus from environment and not represent the bulk of the asteroid.
- Are they made of mostly ice? Mostly light rock? Dense rock? Carbon? (carbon rich asteroid surfaces in the outer Main Belt), puff balls of dust with empty space... pixy dust??

OK, THE *FINAL* LAST SLIDE...

- An earlier version of this Presentation was hurried together before the IOTA meeting in July 2021 and video recorded and posted on YouTube.
- That version erroneously neglected the sun as the major tidal disruptor, instead fixating on Jupiter. Enjoy my live performance – but disregard the Jupiter material! The material in this version, more easily available for me to edit, should be the most reliable source